ATTACHMENT A

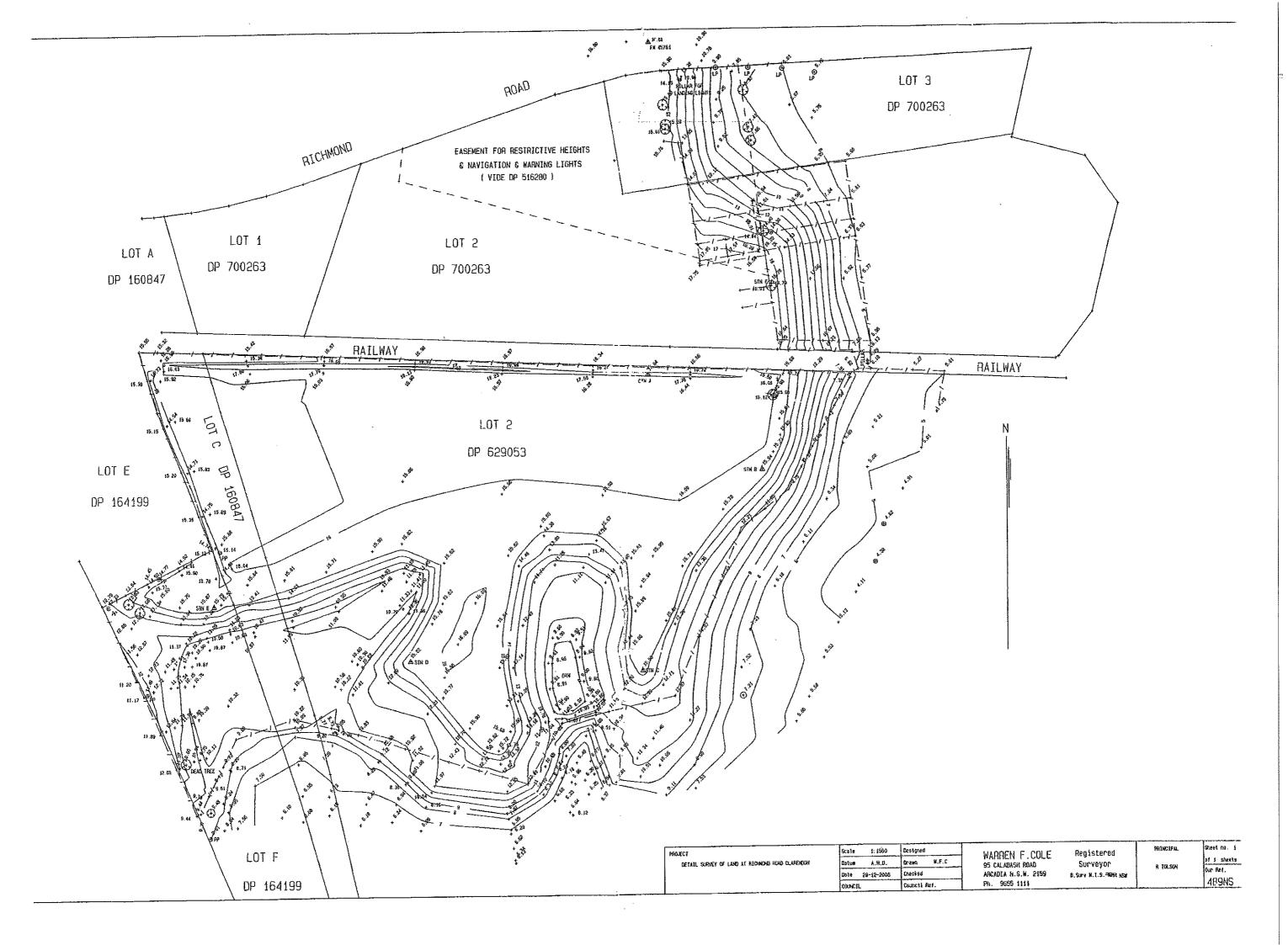
Page 1 of 1



×

Source - NSW Land and Property Management Authority SIX Viewer © six.nsw.gov.au

Sydney - Newcastle Aerial photos (High Resolution) - Ausimage © SKM 2008





NOT TO SCALE

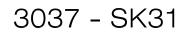
LEVEL 2, 18 OLIVER LANE, 2/290 BOUNDARY ST, SPRING HILL, 7 YOUNG STREET, NEUTRAL BAY, MELBOURNE, VIC 3000. Tel. +61 3 9654 6344 BRISBANE, QLD 4000. Tel. +61 7 3123 5544 SYDNEY, NSW 2089. Tel. +61 2 9909 3344

PROPOSED DEVELOPMENT RICHMOND ROAD, CLARENDON (NSW)

DATE: 26 SEPTEMBER 2013

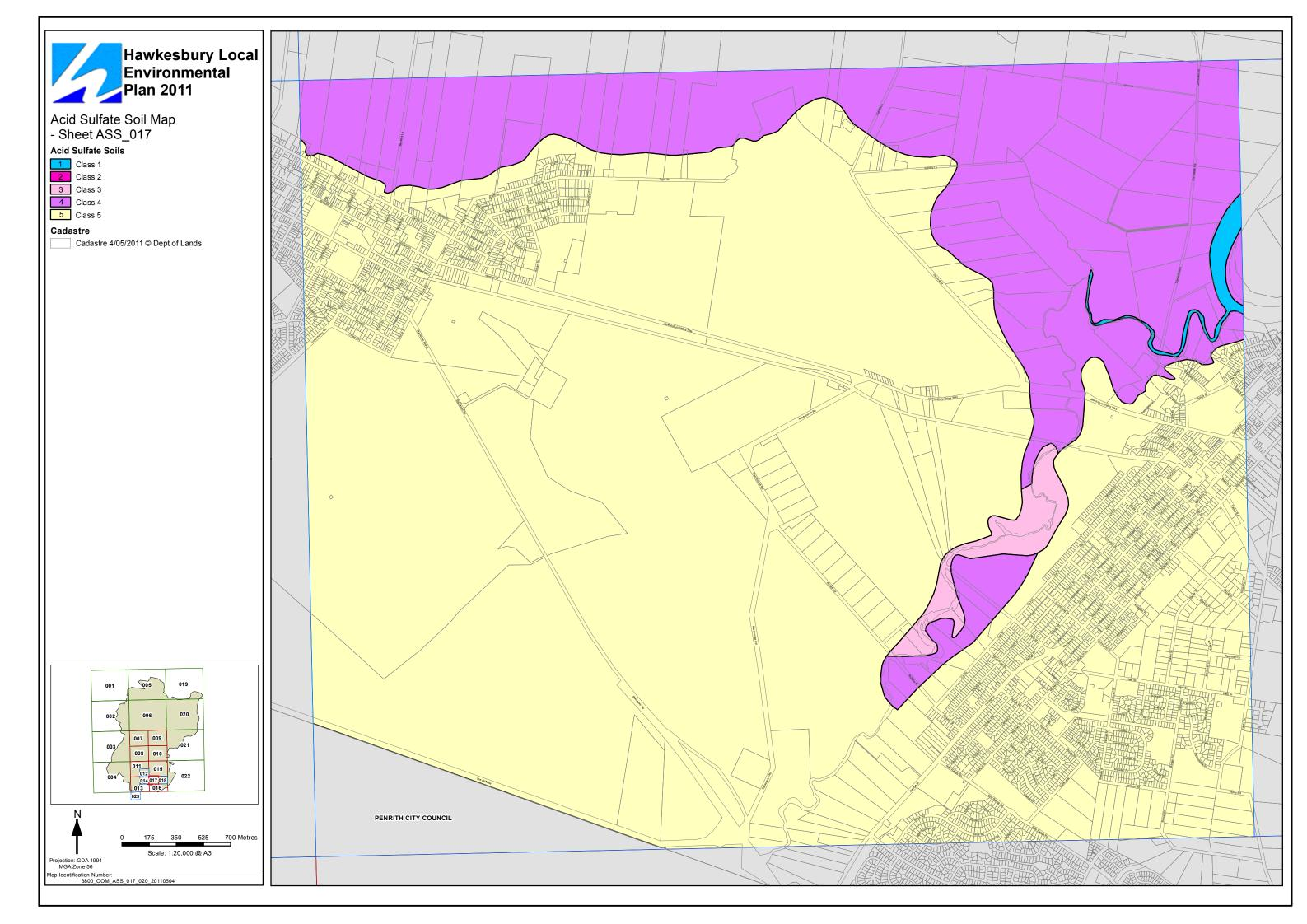
STAGE 1		
SITE AREA	=	3.7 Ha
HARDWARE GFA:	=	11,000 SQM
TENANCY GFA	=	2,200 SQM
SITE COVERAGE:	=	35.6%
CARSPACES (MASTERS)	=	334 (1:32)
CAR SPACES (TENANT)	=	70 (1:31)
total car spaces	=	404
STAGE 2		
SITE AREA	=	7.6 Ha
BULKY GOODS GFA:	=	2,800 SQM
OFFICES GFA:	=	10,000 SQM
SITE COVERAGE:	=	16.0%
CARSPACES (BG)	=	383 (1:7)
CARSPACES (OFFICES)	=	136 (1:73)
total cars	=	519(1:28)
STAGE 3		
SITE AREA	=	15.1 Ha
COMMERCIAL GFA:	=	90,000 SQM
SITE COVERAGE:	=	60%
SUB-TOTAL SITE AREA STAGE 1,2 &3	=	26.4 Ha
RU4 ZONE NORTH OF RAIL CORRIDOR	=	9.7 Ha
RU4 ZONE SOUTH OF RAIL CORRIDOR	=	37.9 Ha
TOTAL SITE AREA	=	74.0 Ha





LEFFLER SIMES ARCHITECTS

ATTACHMENT B



ATTACHMENT C

ADVANCE LEGAL SEARCHERS PTY LTD

(ACN 147 943 842) ABN 82 147 943 842

P.O. Box 149 Yagoona NSW 2199

 Telephone:
 +612 9754 1590

 Mobile:
 0412 169 809

 Facsimile:
 +612 9754 1364

 Email: alsearch@optusnet.com.au

20th March, 2012

GEO-LOGIX PTY LTD

Unit 2309/4 Daydream Street, Building Q2, Level 3, WARRIEWOOD NSW 2102

Attention: Jenna Seymour,

RE:

188 Hawkesbury Valley Way, Clarendon PO # 347636

 Note 1:
 Lot 1 DP 700263 (page 1)

 Note 2:
 Lot 2 DP 700263 (page 5)

Note 1:

Current Search

Folio Identifier 1/700263 (title attached) DP 700263 (plan attached) Dated 17th March, 2012 Registered Proprietor: **R N & N R TOLSONS MANAGEMENT PTY LTD**

Title Tree Lot 1 DP 700263

Folio Identifier 1/700263

Certificate of Title Volume 15038 Folio 139

Certificate of Title Volume 8451 Folios 81 & 82

Certificate of Title Volume 6916 Folio 5

PA 38637

Conveyance Book 2185 No. 907

Conveyance Book 1989 No. 3

Conveyance Book 1480 No. 268

Conveyance Book 940 No. 759

Summary of Proprietors Lot 1 DP 700263

Year

Proprietor

	(Lot 1 DP 700263)
2011 - todate	RN & NR Tolsons Management Pty Ltd
1986 - 2011	Elf Farm Supplies Pty Limited
1985 - 1986	Norman William Tomkins
	Ian Hamilton Tomkins
	James Ernest Tomkins
1984 - 1985	Norman William Tomkins
	Ian Hamilton Tomkins
	James Ernest Tomkins
	Molly Tomkins
	(Lot 1 DP 629053 – CTVol 15038 Fol 139)
1983 – 1984	Norman William Tomkins
	Ian Hamilton Tomkins
	James Ernest Tomkins
	Molly Tomkins
	(Part of Portion 64 and other lands, Parish of St. Matthew – Area
	159 Acres 3 Roods 25 Perches – CTVol 8451 Fols 81 & 82)
1982 - 1983	Molly Tomkins, widow
	Jacob Lauder Raith, company director
1963 - 1982	Ernst Joseph Norman Tomkins, nurseryman
	(Part of Portion 64 and other lands, Parish of St. Matthew – Area
	161 Acres 3 Roods 12 Perches - CTVol 6912 Fol 5)
1962 - 1963	Jacob Lauder Raith, company director
	Ernst Joseph Norman Tomkins, nurseryman
1955 - 1962	Ernst Joseph Norman Tomkins, nurseryman
1955 – 1955	Charles Herbert O'Brien, Farmer
	(Part of Portion 64 and other lands, Parish of St. Matthew – Area
	164 Acres 0 Roods 31 ¼ Perches – Conv Bk 2185 No. 907)
1951 – 1955	Charles Herbert O'Brien, farmer

	(Part of Portion 64 and other lands, Parish of St. Matthew – Area
	164 Acres 0 Roods 31 ¼ Perches – Conv Bk 1989 No. 3)
1946 - 1951	Charles Herbert O'Brien, farmer
1935 – 1946	Charles Herbert O'Brien, farmer
	Marjorie O'Brien, spinster) executrix & executors of the
	Keith Ewington Whitehead) estate of Margaret Maude
	Raymond Zani de Ferranti) O'Brien
1935 - 1935	Charles Herbert O'Brien, farmer
	Margaret Maude O'Brien, spinster
	(Part of Portion 64 and other lands, Parish of St. Matthew – Area
	164 Acres 0 Roods 31 ¼ Perches – Conv Bk 1480 No. 268)
1927 – 1935	Charles Herbert O'Brien, farmer
	Margaret Maude O'Brien, spinster
1927 – 1927	Charles James Roberts, gentleman
	(Part of Portion 64 and other lands, Parish of St. Matthew – Area
	119 Acres 0 Roods 31 ¼ Perches – Conv Bk 940 No. 759)
1910 - 1927	Charles James Roberts, farmer
1899 - 1910	Maria O'Brien, widow

Note 2:

Current Search

Folio Identifier 2/700263 (title attached) DP 700263 (plan attached) Dated 17th March, 2012 Registered Proprietor: **R N & N R TOLSONS MANAGEMENT PTY LTD**

Title Tree Lot 2 DP 700263

Folio Identifier 2/700263

Certificate of Title Volume 15038 Folio 139

Certificate of Title Volume 8451 Folios 81 & 82

Certificate of Title Volume 6916 Folio 5

PA 38637

Conveyance Book 2185 No. 907

Conveyance Book 1989 No. 3

Conveyance Book 1480 No. 268

Conveyance Book 940 No. 759

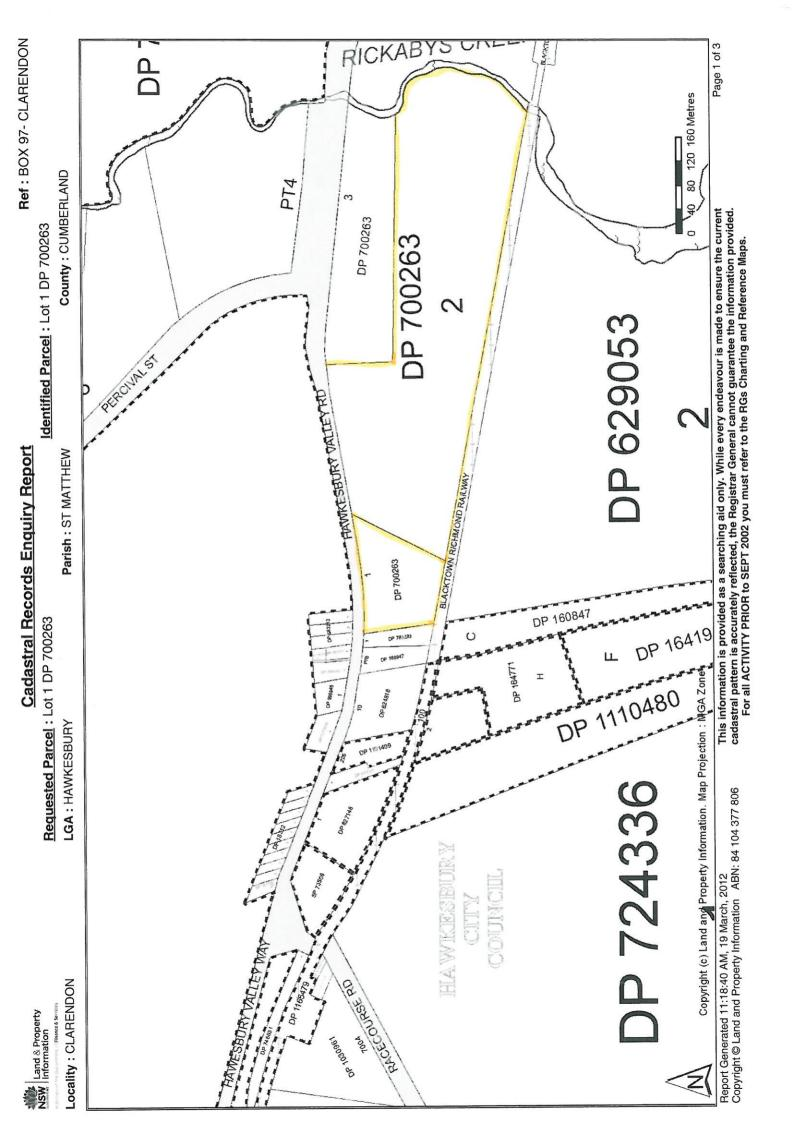
Summary of Proprietors Lot 2 DP 700263

Year

Proprietor

	(Lot 2 DP 700263)
2011 - todate	RN & NR Tolsons Management Pty Ltd
1986 - 2011	Elf Farm Supplies Pty Limited
1985 - 1986	Norman William Tomkins
	Ian Hamilton Tomkins
	James Ernest Tomkins
1984 - 1985	Norman William Tomkins
	Ian Hamilton Tomkins
	James Ernest Tomkins
	Molly Tomkins
	(Lot 1 DP 629053 – CTVol 15038 Fol 139)
1983 - 1984	Norman William Tomkins
	Ian Hamilton Tomkins
	James Ernest Tomkins
	Molly Tomkins
	(Part of Portions 64, 68 & 69 and other lands, Parish of
	St. Matthew – Area 159 Acres 3 Roods 25 Perches –
	CTVol 8451 Fols 81 & 82)
1982 - 1983	Molly Tomkins, widow
	Jacob Lauder Raith, company director
1963 - 1982	Ernst Joseph Norman Tomkins, nurseryman
	(Part of Portions 64, 68 & 69 and other lands, Parish of
	St. Matthew – Area 161 Acres 3 Roods 12 Perches –
	CTVol 6912 Fol 5)
1962 - 1963	Jacob Lauder Raith, company director
	Ernst Joseph Norman Tomkins, nurseryman
1955 - 1962	Ernst Joseph Norman Tomkins, nurseryman
1955 – 1955	Charles Herbert O'Brien, Farmer
	(Part of Portion 64 and other lands, Parish of St. Matthew - Area
	164 Acres 0 Roods 31 ¼ Perches – Conv Bk 2185 No. 907)
1951 - 1955	Charles Herbert O'Brien, farmer

	(Part of Portion 64 and other lands, Parish of St. Matthew – Area		
	164 Acres 0 Roods 31 ¼ Perches – Conv Bk 1989 No. 3)		
1946 - 1951	Charles Herbert O'Brien, farmer		
1935 - 1946	Charles Herbert O'Brien, farmer		
	Marjorie O'Brien, spinster) executrix & executors of the		
	Keith Ewington Whitehead) estate of Margaret Maude		
	Raymond Zani de Ferranti) O'Brien		
1935 - 1935	Charles Herbert O'Brien, farmer		
	Margaret Maude O'Brien, spinster		
	(Part of Portion 64 and other lands, Parish of St. Matthew – Area		
	164 Acres 0 Roods 31 ¼ Perches – Conv Bk 1480 No. 268)		
1927 – 1935	Charles Herbert O'Brien, farmer		
	Margaret Maude O'Brien, spinster		
1927 – 1927	Charles James Roberts, gentleman		
	(Part of Portion 64 and other lands, Parish of St. Matthew – Area		
	119 Acres 0 Roods 31 ¼ Perches – Conv Bk 940 No. 759)		
1910 - 1927	Charles James Roberts, farmer		
1899 - 1910	Maria O'Brien, widow		



Search Results

Page 1 of 2

LPI On-Line



Advance Legal Searchers Ptv Ltd Phone: 02 9754 1590

Advance Legal Searchers Pty Ltd hereby certifies that the information contained in this document has been provided electronically by the Registrar General in accordance with Section 96B(2) of the Real Property Act.

Information provided through Tri-Search an approved LPINSW Information Broker

LAND AND PROPERTY INFORMATION NEW SOUTH WALES - TITLE SEARCH

FOLIO: 1/700263

SEARCH DATE	TIME	EDITION NO	DATE
17/3/2012	2:18 PM	4	6/12/2011

LAND

LOT 1 IN DEPOSITED PLAN 700263 AT CLARENDON LOCAL GOVERNMENT AREA HAWKESBURY PARISH OF ST MATTHEW COUNTY OF CUMBERLAND TITLE DIAGRAM DP700263

FIRST SCHEDULE

R N & N R TOLSONS MANAGEMENT PTY LTD

(CN AG657493)

SECOND SCHEDULE (3 NOTIFICATIONS)

1 RESERVATIONS AND CONDITIONS IN THE CROWN GRANT(S)

- 2 DP629053 RIGHT OF WAY AFFECTING THE LAND SHOWN SO BURDENED IN THE TITLE DIAGRAM
- 3 DP629053 EASEMENT FOR SERVICES AFFECTING THE LAND SHOWN SO BURDENED IN THE TITLE DIAGRAM

NOTATIONS

UNREGISTERED DEALINGS: NIL

*** END OF SEARCH ***



Advance Legal Searchers Pty Ltd Phone: 02 9754 1590 Page 1 of 2

LPI On-Line

Advance Legal Searchers Pty Ltd hereby certifies that the information contained in this document has been provided electronically by the Registrar General.

Information provided through Tri-Search an approved LPINSW Information Broker

LAND AND PROPERTY INFORMATION NEW SOUTH WALES - HISTORICAL SEARCH

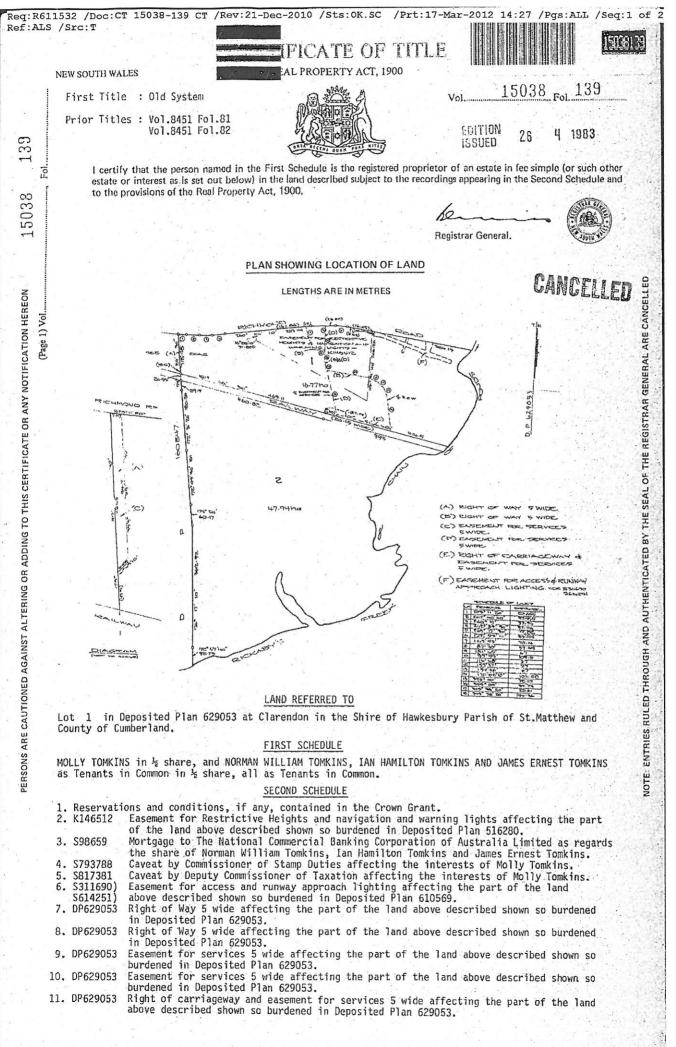
FOLIO: 1/700263

First Title(s): OLD SYSTEM Prior Title(s): VOL 15038 FOL 139

Recorded	Number	Type of Instrument	C.T. Issue
22/2/1984	DP700263	DEPOSITED PLAN	FOLIO CREATED EDITION 1
3/10/1984	V372469	WITHDRAWAL OF CAVEAT	
11/10/1984	V387862	WITHDRAWAL OF CAVEAT	
29/3/1985	V617383	TRANSMISSION APPLICATION -	EDITION 2
21/3/1986 21/3/1986	W254102 W254105	DISCHARGE OF MORTGAGE TRANSFER	EDITION 3
23/6/1994		AMENDMENT: LOCAL GOVT AREA	
16/8/2007	AD348560	CAVEAT	
23/3/2011	AF937571	REJECTED - CHANGE OF NAME	
15/7/2011	AG165610	APPLICATION FOR PREPARATION OF LAPSING NOTICE	
6/12/2011	AG657493	CHANGE OF NAME	EDITION 4
	* * *	END OF SEARCH ***	


** END OF SEARCH ***


Req:R611667 Ref:Geo_Logi	/Doc:DL W254105 /Rev:15-Nov-2010 /Sts:OK.SC /Prt:18-Mar-2012 13:33 /Pgs:ALL /Seq:1 of 1 x - Clare /Src:T	1 N
	(). W254105	
***1.0	AT TRANSFER REAL PROPERTY ACT. 1900 T 314 or 4 X R33	.6.2.4.1.
8 UO	Torrens Title Reference If Parc Only, Defete Whole and Give Details Location	
TAMP - DUTY DESCRIPTION OF LAND Note (1)	IDENTIFIER 1/700263 WHOLE	
TRANSFEROR		
Note (b) D	NORMAN WILLIAM TOMKINS, IAN HAMILTON TOMKINS, JAMES ERNEST TOMKINS as Tenants in Common in 1/2 share and the said N.W. TOMKINS, I. H. TOMKINS, and J.E. TOMKINS as Joint Tenants in 1/2 share	
ESTATE 77 Note (c) D	(the abovenamed TRANSFEROR) hereby acknowledges receipt of the consideration of \$ 550,000.00 being the same consideration as set and transfers an estate in fee simple In the land above described to the TRANSFEREE this day between the partice of the consideration of \$ 550,000.00 being the same consideration as set out in Memoranda of Transfer dated	.4. E
TRANSFEREE m Note (d) IIIIIIIIIIIIIIIIIIIIIIIIIIIIIIIIIIII	ELF FARM SUPPLIES PTY. LIMITED having its registered office at State of the second s	
TENANCY Note (e)	as joint tenants/tenants in common	
PRIOR ENCUMBRANCES Note (1)	subject to the following PRIOR ENCUMBRANCES 1. 2. 3.	10
EXECUTION Note (g)	DATE 11Th MARCH, 1986 We hereby certify this dealing to be correct for the purposes of the Real Property Act, 1900. Signed in my presence of the transferor who is personally known to me Signature of Witness Signature of Witness Jam & ANDRON MOFFATT	
-	Name of Witness (BLOCK LETTERS) Source Statistics Signature of Transferor Address and occupation of Witness	
Note (g)	Signed in my presence by the transferee who is personally known to me Signature of Witness	
	Address and occupation of Witness	an an
	Address and occupation of vvtness JOHN F. CARTWRIGHT	
TO BE COMPLETED BY LODGING PARTY	LODGED BY BUXTONS GURR & CO Herewith.	
Notes (h) and (i)	In R.G.O. with	
	Delivery Box Number 617E Produced by	
OFFICE USE ONLY	Checked Passed RECISTERED19 Secondary Directions	
	Signed Extra Fee 21 MAR 1999 Registrar General Delivery Directions CH VP	
	그는 것을 하는 것을 수 있다. 이렇게 싶은 것을 하는 것을 하는 것을 하는 것을 하는 것을 하는 것을 수 있는 것을 수 있다. 이렇게 싶은 것을 하는 것을 수 있는 것을 것을 수 있는 것을 것을 수 있는 것을 수 있는 것을 수 있는 것을 수 있는 것을 것을 수 있는 것을 수 있는 것을 것을 수 있는 것을 것을 것을 것을 것을 수 있는 것을 것을 수 있는 것을 것을 것을 수 있는 것을 것을 것을 것을 수 있는 것을 것을 수 있는 것을 것을 수 있는 것을 것을 것을 것을 것 같이 않는 것을 것을 것 같이 않는 것을 것 않는 것을 것 않는 것을 것 같이 않는 것을 것 같이 않는 것을 것 같이 않는 것을 것 같이 않는 것 같이 않는 것 같이 않는 것 않는 것 같이 않는 것 않는	6

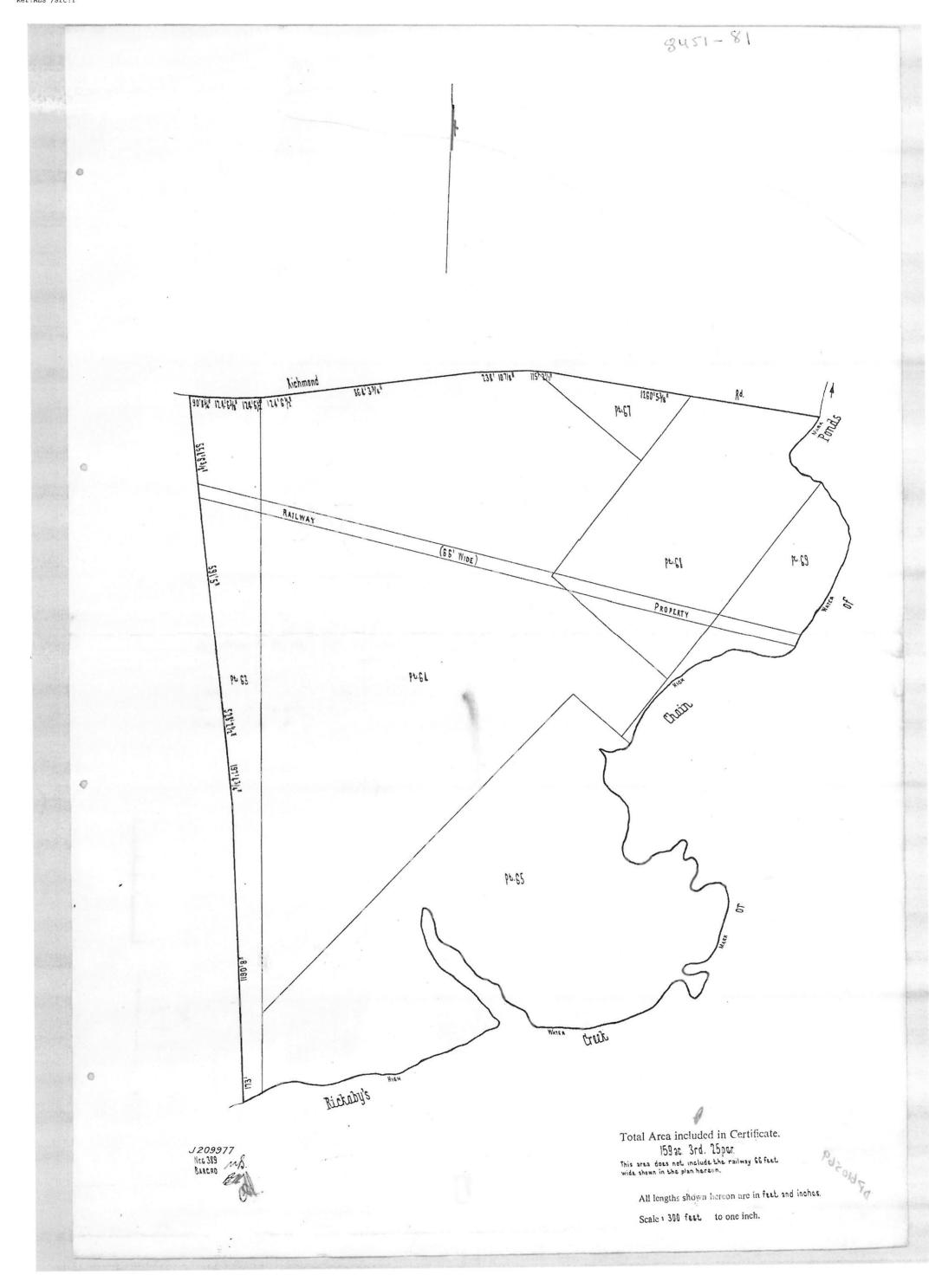



(Page 2 of 2 pages)	Vol	15038 J	39
	-	L.O. 1066 D. West, Gover	
	FIRST SCHEDULE (continued)		
	REGISTERED PROPRIETOR		Registrar Genera
	SECOND SCHEDULE (continued)		
	PARTICULARS	Registrar Gene	eral CANCELLATIO
Interests created pursuant to Sec			
by the registration of Deposited	Plan. 700263 REGISTERED 20-2-1984	Ser	-
	DP/SP700263 Registered 22.2.1984		
	This folio is cancelled as to whole / part upon creation of computer folios for lots $1-3$ in t		
	abovementioned plan.	ine	
	to (des.)		
	de la companya		
	A CONTRACTOR OF THE OWNER OWNER OF THE OWNER OWNER OF THE OWNER OWNE OWNER OWNE		
	Registrar General.	-	
		NGS	
	Registrar General.	NGS	
1- 20	Registrar General.	NGS	
4 4 6 7 7	Registrar General.	NGS	
1020-1- 1020-1020-	Registrar General.	NGS	

			2043 11,62-1 K 1103
	Primary Application No. 38637	New South Wales	[CERTIFICATE OF TITLE]
	Reference to last Title	Lefa 2	TELANCY IN COMMON
	Volume 6916 Polio 5		TREAMON IN COMMON
			RÉGISTER BOOK
			VOL. 8451 FOL 81
		C CUELEBOOND	Issued on Order No. J209977
			CANCELLEP W
	ERNEST JOSEPH NORMAN TONKING of Formald	Mundammun da una di	
	subject nevertheless to the reservations	and conditions if any contained in the rele	ate in Eas Simple, in an undivided one half- want Grants and also subject to such encumbr
	liens and interests as are notified hereo	n in Those pieces of land in the Municipali	ty of Windsor Parish of St. Natthew and Cour
	Cumberland shown in theplan baraon being .	the lands described in the Schedule hereund	er.
	and the second s	CAUDANTER	
		SCHEDAILE	
	Number of Portion	Vame of Grantee	Date of Grant
	Pt. 67	James Smith	lst_Juge1797
	Pt. 68	Thomas Eather	
	Pt. 69 Pt. 65	Thomas El bury	l
	Pt. 64	Robert Braithwaite	18th December 1799 20th June 1800
'n.	Pt. 63	William Nggy	
notification thereon.			
Ś			
or a	Signed in the presence of Starinfort NOTIFICATION REFER	RED TO	Amathon (())
or a	NOTIFICATION REFER		Registrar General.
or a	NOTIFICATION REFER	doted 31st march 1966 18	Registrar General.
or a	NOTIFICATION REFER	dated 3) st march 1966	Registrar General.
or a	NOTIFICATION REFER	doted 31 st march 1966 to be of an Educant FEGISTERED	Registrar General.
or a	NOTIFICATION REFER	doted 31 st hard 1966 toolia of an Estement MEGISTERED spitic and eraring Fransmission in the dark instruct fransmission	Registrar General.
or a	NOTIFICATION REFER	doted 3) st march 1966 too ha of an Edenant MEGISTERED igatic and erroring Fransmission in the dark istimed Fransmission ind in Certificate lecting that fact of	Registrar General.
or a	NOTIFICATION REFER	dated 31st March 1966 to be of an Edenant FEGISTERED gates and enviring The dark istence () Stanssmission and in Certificate coting that fact of	Registrar General.
or a	NOTIFICATION REFER	dated 31st March 1966 to be of an Edenant FEGISTERED gates and enviring The dark istence () Stanssmission and in Certificate coting that fact of	Registrar General.
or a	NOTIFICATION REFER	doted 31st March 1966 doted 31st March 1966 gatic and energy and and istance of Illenson issue and an Costy ate comp that part of we as dide of the leighter being	Registrar General.
against altering or adding to this Certificate or a	NOTIFICATION REFER	dated 31st March 1966 to be of an Estenant FEGISTERED gates and erroring in the dark istence of Stanssmissi in an Certy ate coting that part of ist and disting SG14258 T	Registrar General.
against altering or adding to this Certificate or a	NOTIFICATION REFER	deted 31st March 1966 deted 31st March 1966 gate of an Estenant gate and enviring and in Certificate corning that part of corn as dide of a leighte being SG14258 T and corner	Registrar General. PROFRIETOR Molly Tomkins by MARKINS BY MARKINS MA
against altering or adding to this Certificate or a	NOTIFICATION REFER	dated 31st hard 1966 to be of an Estenant AEGISTERED gatic and energy in the date istened Stransmission when is certificate comp that part of in as die of the leighte being SG14258 T and cunical Shown so	Registrar General.
or a	NOTIFICATION REFER	dated 31st hard 1966 to be of an Estenant AEGISTERED gatic and energy in the date istened Stransmission when is certificate comp that part of in as die of the leighte being SG14258 T and cunical Shown so	Registrar General. PROFILIETOR Molly Tomkins by PROFILIETOR Molly Tomkins by REGISTRAR GENERAL Tansfer and Easer Count. Fasoment for ac y apploach Walting a flecting the lar by idend in DP610569: Registered
are cautioned against altering or adding to this Certificate or a	NOTIFICATION REFER	detid 31st March 1966 detid 31st March 1966 de ha of an Edenant Precistrese gatic and enviring and interned Stanson as the cong that part of un as dide of re heighte being Solues of Shown so Jeneral 1 15-7-1482	Registrar General.
are cautioned against altering or adding to this Certificate or a	NOTIFICATION REFER	detid 31st March 1966 detid 31st March 1966 de ha of an Edenant Precistrese gatic and enviring and interned Stanson as the cong that part of un as dide of re heighte being Solues of Shown so Jeneral 1 15-7-1482	Registrar General. PROFILIETOR Molly Tomkins by PROFILIETOR Molly Tomkins by REGISTRAR GENERAL Tansfer and Easer Count. Fasoment for ac y apploach Walting a flecting the lar by idend in DP610569: Registered
are cautioned against altering or adding to this Certificate or a	NOTIFICATION REFER	doted 31st March 1966 doted 31st March 1966 de ha of an Edenant gatea and examply and and istance of the dark istance of the dark istance of the dark of	Registrar General.
are cautioned against altering or adding to this Certificate or a	NOTIFICATION REFER	doted 31st had 1966 doted 31st had 1966 dote and on Enerent gate and instructory and in Conty: ate cong that part of and control of and	Registrar General.
are cautioned against altering or adding to this Certificate or a	NOTIFICATION REFER	detid 31st had 1966 detid 31st had 1966 getein of an Enement getein and energy and in tertigicate corring that part of an as dide of a lighter being SG14258 T Shown so Jeneal. Stown So 15.7-1982 Marsens cre by charged This deed 1	Registrar General.
are cautioned against altering or adding to this Certificate or a	NOTIFICATION REFER	datid 31st March 1966 de the of an Edenant Précistre Beb gates and enviring in the dard instrume of Islandon 1851 un as dite of re leighte bring Jeneral IS-7-1982 Store Construction of IS-7-1982 Store Construction of IS-7-1982 Store Construction of IS-7-1982 Store Construction of IS-7-1982 Islandon Construction of Islandon of Isl	Registrar General.









·•••

..

9

÷, . . 10 : ... : . .

1.

1

1 ..

. .

·.

11-5

Ragisticoul 14=1-1000

pe


RECISTRAN GENERAL

	A Sec O' I' O'POIN Y	2043 11.63-1 K 1(D)
Primary Application No. 38637	New South Wales	[CERTIFICATE OF TITLE]
Reference to last Title		TINIAIOY IN COMMIN
Volume 6916 Folio 5		
		CANCELLED W
		Vol. 8451 Fol 81
		Issued on Order No. J200017
		CHAICANGE F ? La
ERNEST JOSEPH NORMAN TOLKINS, or	f Enfield, Nursaryman is now the proprietor of on Es	tate_in_Fag_Simple. in an undivided one bals
subject nevertheless to the rese	ervations and conditions if any contained in the rol	event Grants and also subject to such oncumb
liens and interests as are notif	fied hereon in Those pieces of land in the Municipal	Lty of Windsor Parish of St. Matthew and Cou
Cumberland shown in theplan here	on heing the lands described in the Schedule hereun	ler,
Number of Portion		Date of Grant
Ft. 67	James Smith	
Ft. 68		
<u>Ft. 65</u>		
Pt. 64		
		20th_Juna1900
EXCEPTING THEREOUT: the railway	7 66 fost wide shown in the plan hereon.	
In witness whereof T have have	nto-signed my wave and affixed my Soal, this	
	nto-signed my wave and affixed my Soal, this	Third day or June
In witness whereof I have horen Signed in the presence of So	nto-signed my wave and affixed my Soal, this	
In witness whereof I have horen Signed in the presence of So	weenfort	Third day or Junit
In witness whereof I have horen Signed in the presence of So	2 66 foot wide shown in the plan hereon.	Third day of Junit
In witness whereof I have have Signed in the presence of So NOTIFICATION A No. K144513 Joanfer a 10 10 10 10 10 10 10 10 10 10	2 66 foot wide shown in the plan horeen. note signed my runne and affixed ray Soal, this weenfort in the plan horeen in the plan horeen in the source of the source of the source of the source of the detector of the dete	Third day or Jung Januatson Registrar General
In witness whereof I have haven	2 66 foot wide shown in the plan hereon. Into signed my rune and affixed my Soal, this wornfort i ON REFERRED TO ind Grant deteil 3100 Merch 1916 i of Austrchia of an Coverent MEGISTERET and havyintion and usering	Third day of June Januataon Registrar Genoral (194" Children Registrar Genoral (194" Children Registrar Genoral (194" Children Registrar Genoral (194" Children Den Children (194" Childre
In witness whereof I have have Signed in the presence of So NOTIFICATION A No. K144513 Joanfer a 10 10 10 10 10 10 10 10 10 10	2 66 foot wide shown in the plan horeen. note signed my rume and affixed my Soal, this weather to the shown in the plan horeen. N REFERRED TO and from t detect 3100 Merch 19/16 of fullischie of an Colonal 19/16 and havyertion and examply fiedistrement and havyertion and examply fiedistrement	Third day of June Januataon Registrar Genoral (194" Children Registrar Genoral (194" Children Registrar Genoral (194" Children Registrar Genoral (194" Children Dentation (194 Complete States)
In witness whereof I have haven Signed in the presence of Do NOTIFICATION A No. KILLS I. Icanifer a S to the Commanuscalise for Kentricture Reights Lights (as more fully	2 66 foot wide shown in the plan hereon. Into signed my rune and affixed my Soal, this wornfort i ON REFERRED TO ind Grant deteil 3100 Merch 1916 i of Austrchia of an Coverent MEGISTERET and havyintion and usering	Third day of June Januataon Registrar Genoral (194" Children Registrar Genoral (194" Children Registrar Genoral (194" Children Registrar Genoral (194" Children Dentation (194 Complete States)
In witness whereof I have haven Signed in the presence of Do NOTIFICATION A No. KILLS I. Icanifer a S to the Commanuscalise for Kentricture Reights Lights (as more fully	2 66 foot wide shown in the plan horeen. note signed my rume and affixed my Soal, this weather to the shown in the plan horeen. N REFERRED TO and from t detect 3100 Merch 19/16 of fullischie of an Colonal 19/16 and havyertion and examply fiedistrement and havyertion and examply fiedistrement	Third day of June Januataon Registrar General.
In witness where of I have have Signed in the presence of Do NOTIFICATION A No. KIth 512 Icomfee a is to the Commanwealse for Kentricture Right dights (as more fully affunctement to the la of Lick Not. 7719 feel Se land widen deter	2 56 foot wide shown in the plan hereon. anto-signed my rune and affixed my Soal, this woenfort DN REFERRED TO and Grant detid 3100 Merchighthe ind Grant detid 3100 Merchighthe and Grant detid 3100 Merchighthe ind Grant detid 3100 Merchighthe inter and compared an indicate ind compared an indicate ind compared an indicate ind affecting in Apart of inter a data of	Third day of June Januataon Registrar Genoral (194" Children Registrar Genoral (194" Children Registrar Genoral (194" Children Registrar Genoral (194" Children Dentation (194 Complete States)
In witness where of I have hoven Signed in the presence of So NOTIFICATION A No. Klab 512 Icanifer a for Kennicture theight for Kennicture theight hights (as more fully affairtement to the se land within deter forfored rostment for	2 56 foot wide shown in the plan hereon. anto-signed my rune and affixed my Soal, this woenfort DN REFERRED TO and Grant detid 3100 Merchighthe ind Grant detid 3100 Merchighthe and Grant detid 3100 Merchighthe ind Grant detid 3100 Merchighthe inter and compared an indicate ind compared an indicate ind compared an indicate ind affecting in Apart of inter a data of	Third day of June Jonatason Registrar Genoral Phoppheron molly Tomkins by on S446 & 31. Registrand 15-7-1982
In witness whereof I have hoven Signed in the presence of NOTIFICATION NOTIFICATIO	2 66 foot wide shown in the plan hereon. Into signed my rune and affixed my Soal, this would be and affixed my Soal, this would be and affixed my Soal, this would be an end affixed my Soal, this would be affect affired of a first of a fi	Third day of June Januataon Registrar General.
In witness where of I have hoven Signed in the presence of So NOTIFICATION A No. Klab 512 Icanifer a for Kennicture theight for Kennicture theight hights (as more fully affairtement to the se land within deter forfored rostment for	2 66 foot wide shown in the plan hopeon. Into signed my ware and affixed my Soal, this work of S ON REFERRED TO and Grant detid 3100 Merch 19/16 of Ruttocha of an Extension and havgistion and examing Let out in the starming Let out in th	Third day or Jung Januatson Registrar General Phoppheron Molly Tomkins by on S446 & 31: Registrand 15-7-1982 REGISTRAR GENERAL
In witness whereof I have hoven Signed in the presence of NOTIFICATION NOTIFICATIO	2 66 Loet wide shown in the plan hereon. Into signed my rune and affixed my Soal, this wornfort DN REFERRED TO DN REFERRED TO and Grant detail 3100 Merch 1916 ind frank detail 3100 Merch 1916 ind frank detail 3100 Merch 1916 ind frank detail 3100 Merch 1916 ind comparison and extremy inter out in the instrument of the frank of ind comparised in instrument of interd shown as date of int	Third day of Inder Januaron (1941) Registrar Genoral (1941) Phopphieron molly for hins by on Sa46.831. Registrind 15-7-1982 REGISTRAR GENERAL REGISTRAR GENERAL
In witness whereof I have hoven Signed in the presence of NOTIFICATION NOTIFICATIO	2 66 Loot wide shown in the plan horeon. noto signed my nume and affixed my Soal, this wornfort i DN REFERRED TO and frant detect 3100 Merch 19/66 i and for and and examing det out on the instrument if finismiks 1 and composed in inficante inficante information of bits of interactive heights being if and a fits of interactive heights being if and a fits of interactive heights being information in the instrument if and composed in the of interactive heights being if and a fits of interactive heights being if and a fits of interactive heights being	Third day or Jung Januatson Registrar General Phoppieron Molly Tomkins by on S446 & 31: Registring 15-7-1982 REGISTRAR GENERAL Manual Extended String the la
In witness whereof I have hoven Signed in the presence of NOTIFICATION NOTIFICATIO	2 66 Loot wide shown in the plan horeon. noto signed my nume and affixed my Soal, this wornfort i DN REFERRED TO and frant detect 3100 Merch 19/66 i and for and and examing det out on the instrument if finismiks 1 and composed in inficante inficante information of bits of interactive heights being if and a fits of interactive heights being if and a fits of interactive heights being information in the instrument if and composed in the of interactive heights being if and a fits of interactive heights being if and a fits of interactive heights being	Third day of Inne Antalson Registrar General Registrar General Phoppheron molly for hins by on S446.831. Registrand 15-7-1982 REGISTRAR GENERAL REGISTRAR GENERAL Inne REGISTRAR GENERAL Inne REGISTRAR GENERAL Inne REGISTRAR GENERAL Inne REGISTRAR GENERAL Inne Phoppheron for a is approach high hing a ffecting the la buildnad in DP610569. Registered

Inconstruction pursuities to Section 2013 Conveyancing Act, 1918, By the englateration of Deposition Plan 629053

New Certificates of Title have issued on 26-4-1983


This deed is cancelled as so whole



EPHIL

CARLO

Gw.Bw



Berlin and all and

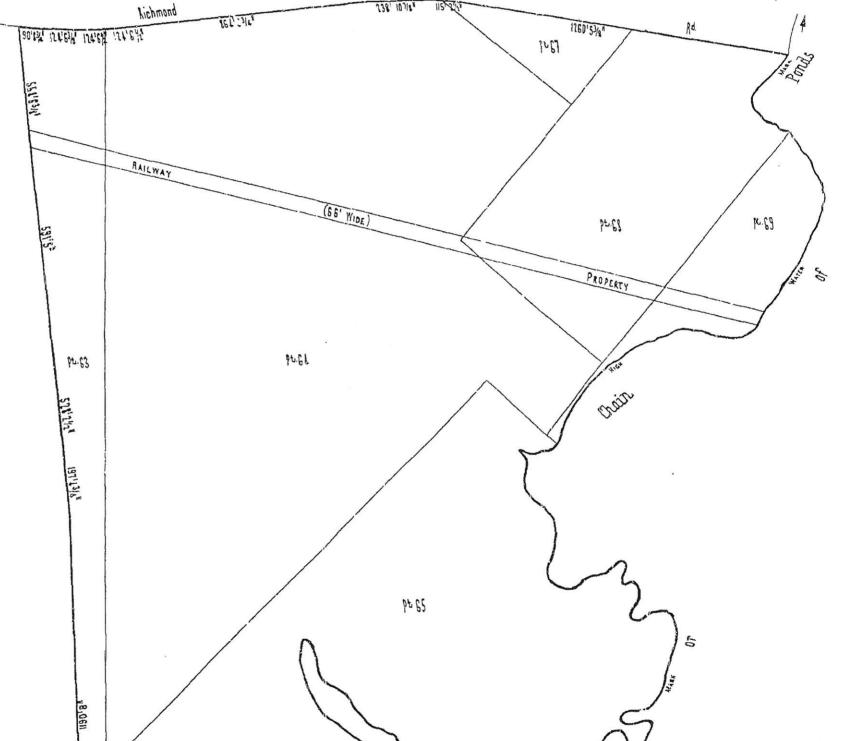
South Martine Contract

- " Chest) . Lot the

1

and the second

,



0

1

٠

ić.

۲




NEG 389 BLACRO Total Area included in Certificate. 15932 3rd. 25por. This area does not include the railway S6 feet wide shown in the plan horson.

All lengths shown bereon are in feet and inches.

Scale : 300 fast to one inch.

Req:E524587 /Doc:CT 8451-81 /Rev:12-Nov-2009 /Sts:OK.OK /Prt:17-Mar-2012 14:35 /Pgs:ALL /Seq:8 of 8 Ref:ALS /Src:T

	 		Land and Prop
			ŗ
<u>.</u>			
		X	



Search Results

LPI On-Line



Advance Legal Searchers Ptv Ltd Phone: 02 9754 1590

Advance Legal Searchers Pty Ltd hereby certifies that the information contained in this document has been provided electronically by the Registrar General in accordance with Section 96B(2) of the Real Property Act.

Information provided through Tri-Search an approved LPINSW Information Broker

LAND AND PROPERTY INFORMATION NEW SOUTH WALES - TITLE SEARCH

FOLIO: 2/700263

SEARCH DATE	TIME	EDITION NO	DATE
17/3/2012	2:19 PM	4	6/12/2011

LAND

LOT 2 IN DEPOSITED PLAN 700263 AT CLARENDON LOCAL GOVERNMENT AREA HAWKESBURY PARISH OF ST MATTHEW COUNTY OF CUMBERLAND TITLE DIAGRAM DP700263

FIRST SCHEDULE

R N & N R TOLSONS MANAGEMENT PTY LTD

(CN AG657493)

SECOND SCHEDULE (7 NOTIFICATIONS)

1 RESERVATIONS AND CONDITIONS IN THE CROWN GRANT(S)

-		
2	K146512	EASEMENT FOR RESTRICTIVE HEIGHTS & NAVIGATION &
		WARNING LIGHTS AFFECTING THE LAND SHOWN SO BURDENED IN
		THE TITLE DIAGRAM

- 3 DP629053 RIGHT OF WAY AFFECTING THE LAND SHOWN SO BURDENED IN THE TITLE DIAGRAM
- 4 DP629053 EASEMENT FOR SERVICES AFFECTING THE LAND SHOWN SO BURDENED IN THE TITLE DIAGRAM
- 5 DP629053 RIGHT OF CARRIAGEWAY & EASEMENT FOR SERVICES AFFECTING THE LAND SHOWN SO BURDENED IN THE TITLE DIAGRAM
- 6 DP700263 EASEMENT FOR ELECTRICITY SUPPLY OVER EXISTING LINE APPURTENANT TO THE LAND ABOVE DESCRIBED
- 7 I489222 EASEMENT FOR TRANSMISSION LINE AFFECTING THE PART OF THE LAND ABOVE DESCRIBED SHOWN SO BURDENED IN DP644560

NOTATIONS

UNREGISTERED DEALINGS: NIL

*** END OF SEARCH ***





Page 1 of 2

LPI On-Line

Advance Legal Searchers Pty Ltd hereby certifies that the information contained in this document has been provided electronically by the Registrar General.

Information provided through Tri-Search an approved LPINSW Information Broker

LAND AND PROPERTY INFORMATION NEW SOUTH WALES - HISTORICAL SEARCH

SEARCH DATE ------17/3/2012 2:20PM

FOLIO: 2/700263


First Title(s): OLD SYSTEM Prior Title(s): VOL 15038 FOL 139

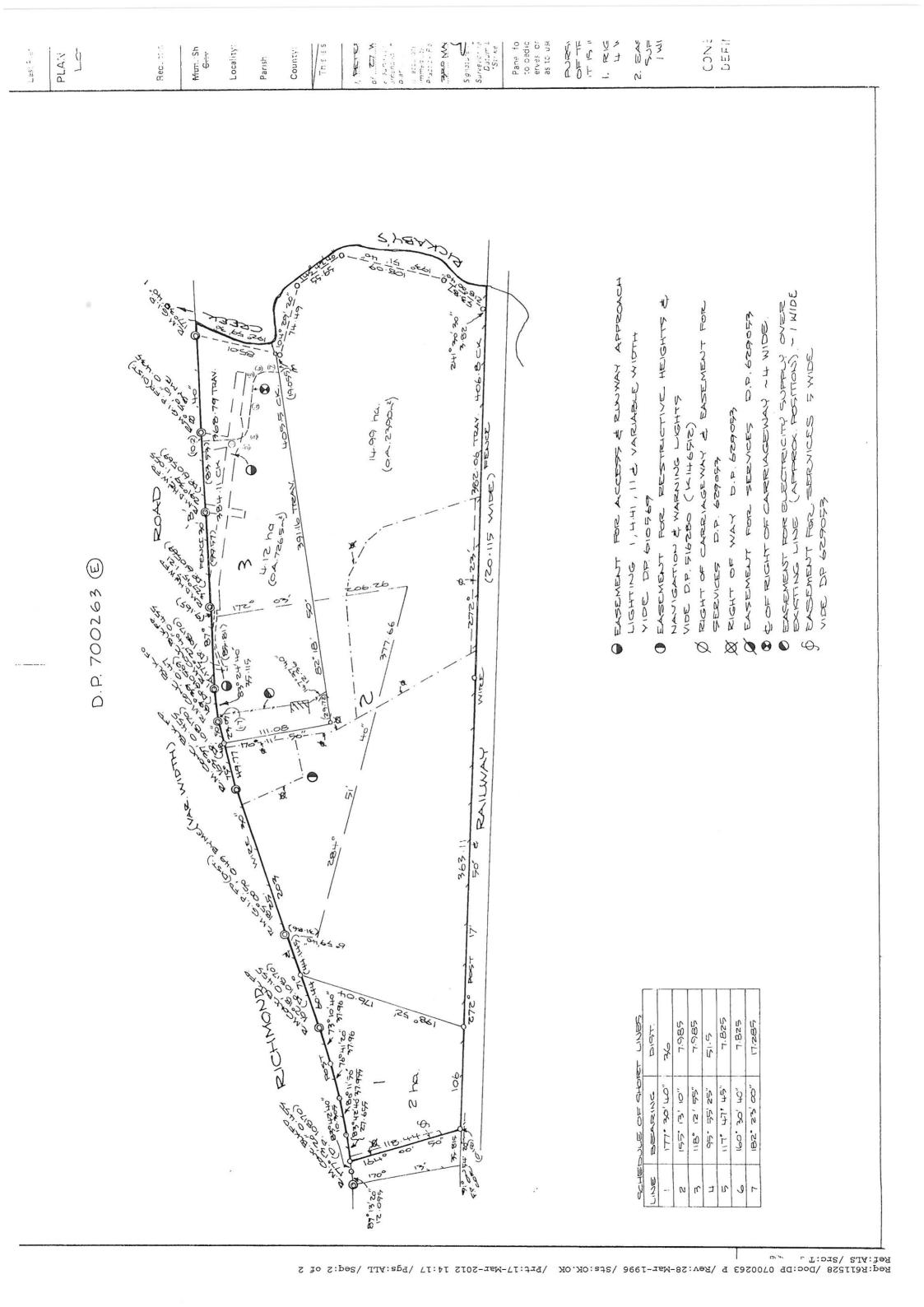
Recorded	Number	Type of Instrument	C.T. Issue
22/2/1984	DP700263	DEPOSITED PLAN	FOLIO CREATED EDITION 1
3/10/1984	V372469	WITHDRAWAL OF CAVEAT	
11/10/1984	V387862	WITHDRAWAL OF CAVEAT	
29/3/1985	V617383	TRANSMISSION APPLICATION \sim	EDITION 2
	W254102 W254104		EDITION 3
12/6/1991	DP644560	DEPOSITED PLAN	
2/12/1992	E945101	DEPARTMENTAL DEALING	
5/10/1993	I489222	RESUMPTION APPLICATION	
23/6/1994		AMENDMENT: LOCAL GOVT AREA	
16/8/2007	AD348560	CAVEAT	
23/3/2011	AF937571	REJECTED - CHANGE OF NAME	
15/7/2011	AG165610	APPLICATION FOR PREPARATION OF LAPSING NOTICE	
6/12/2011	AG657493	CHANGE OF NAME	EDITION 4
	***	END OF SEARCH ***	

D. P. 700267 E <	In Ratio 1, 3-C Lengtrs at Lengtrs at Lengtrs at Lengtrs at Langt at inab (Dente fi inab) (Dente fi inab) (Den	CONSENT SRATOR CARENCE CARANTER IN THE CONVENTION CARENCE ACT. RICHT OF CARENCE CARENCE CARANTER LINICE RICHT OF CARENCE CARENCE CARENCE RICHT OF CARENCE	376 138C 138C 138C 138C
		 EXSEMENT FOR ACCESS & RUNWAY APPROACH LIGHTING 1, 441, 11 & VARIABLE WIDTH VIDE DP \$105467 EASEMENT FOR RESTRACTIVE HEIGHTS & NOCE DP \$105467 EASEMENT FOR RESTRACTIVE HEIGHTS & NOCE DP \$105667 REATOR REARING LIGHTS & NOCE DP \$105667 REATOR REARING LIGHTS & REATOR REARING LIGHTS & REATOR REARING LIGHTS & REATOR REARING LIGHTS & REATOR SERVICES DP 6209057 EASEMENT FOR SERVICES DP 6209057 EASEMENT FOR SERVICES DP 6209057 EASEMENT FOR SERVICES THE SUPPLY OVER EXCENTER RELECTION SUPPLY	 7 170 101 1210 1220 230 1240 250 260 260 300 310 340 360 360<!--</td-->
	Revenue de la construction de la	10-15 OF GHORT LIVES	

Req:R611528 /Doc:DP 0700263 P /Rev:28-Mar-1996 /Sts:OK.OK /Prt:17-Mar-2012 14:17 /Pgs:ALL /Seq:1 of 2 Ref:ALS /Src:T







ATTACHMENT D





GEO-LOGIX PTY LTD UNIT 2309, 4 DAYDREAM STREET WARRIEWOOD NSW 2102

Ph: (02) 9979 1722 Fax: (02) 9979 1222

Aerial Photograph – 1947 PHASE I ENVIRONMENTAL SITE ASSESSMENT

188 Hawkesbury Valley Way, Clarendon, NSW, 2756

Drawn: TL

Project No. 1201022

Checked: DG

Date: 12/7/2012

Ν





GEO-LOGIX PTY LTD UNIT 2309, 4 DAYDREAM STREET WARRIEWOOD NSW 2102

Ph: (02) 9979 1722 Fax: (02) 9979 1222

Aerial Photograph – 1961 PHASE I ENVIRONMENTAL SITE ASSESSMENT

188 Hawkesbury Valley Way, Clarendon, NSW, 2756

Drawn: TL

Project No. 1201022

Checked: DG

Date: 12/7/2012

Ν





GEO-LOGIX PTY LTD UNIT 2309, 4 DAYDREAM STREET WARRIEWOOD NSW 2102

Ph: (02) 9979 1722 Fax: (02) 9979 1222

Aerial Photograph – 1970 PHASE I ENVIRONMENTAL SITE ASSESSMENT

188 Hawkesbury Valley Way, Clarendon, NSW, 2756

Drawn: TL

Project No. 1201022

Checked: DG

Date: 12/7/2012





Ph: (02) 9979 1722 Fax: (02) 9979 1222

Aerial Photograph – 1982 PHASE I ENVIRONMENTAL SITE ASSESSMENT

188 Hawkesbury Valley Way, Clarendon, NSW, 2756

Drawn: TL

Project No. 1201022

Checked: DG

Date: 12/7/2012





Ph: (02) 9979 1722 Fax: (02) 9979 1222

Aerial Photograph – 1994 PHASE I ENVIRONMENTAL SITE ASSESSMENT

188 Hawkesbury Valley Way, Clarendon, NSW, 2756

Drawn: TL

Project No. 1201022

Checked: DG

Date: 12/7/2012





Ph: (02) 9979 1722 Fax: (02) 9979 1222

Google Image – 2005 PHASE I ENVIRONMENTAL SITE ASSESSMENT

188 Hawkesbury Valley Way, Clarendon, NSW, 2756

Drawn: TL

Project No. 1201022

Checked: DG

Date: 12/7/2012





Ph: (02) 9979 1722 Fax: (02) 9979 1222

Google Image – 2010 PHASE I ENVIRONMENTAL SITE ASSESSMENT

188 Hawkesbury Valley Way, Clarendon, NSW, 2756

Drawn: TL

Project No. 1201022

Checked: DG

Date: 12/7/2012

ATTACHMENT E

Jenna Seymour

From:	Carmen Waters <carmen.waters@hawkesbury.nsw.gov.au></carmen.waters@hawkesbury.nsw.gov.au>
Sent:	Tuesday, 20 March 2012 1:00 PM
To:	'jseymour@geo-logix.com.au'
Subject:	Response - Customer Requset - GIPA Application - 188 Hawkesbury Valley Way,
Attachments:	Clarendon Outgoing - Letter to tenant (copy to owner) cease use of premises as a waste storage facility.pdf; _Certificationhtm

Attachments: **Outgoing - Letter to tenant (copy to owner) cease use of premises as a waste storage facility**

Dear Ms Seymour

Informal Access Request

Reference is made to your request dated 16 March 2012 to obtain information associated with 188 Hawkesbury Valley Way, Clarendon. It is acknowledged that you are acting on behalf of the owner in this matter.

As discussed today and as requested please find attached a copy of the letter associated with the waste that was stored on the premises in 2010 (it is advised that our system has automatically updated the date to reflect today's date). Also a screen print of Council's database of the approvals associated with the premises below.

RAM Application Number	Application Description	
🖃 🧰 <all results=""></all>		_
42.07972	Medium Risk - Area of Land 138400 sq m 300 m from water course	
	Sewage Management Facility License	
-D C 80002/86		
-D B0448/86		
-DC B0718/87	AG Shed	
-DC 80996/86	FARM SHED	
-D0051/90	Receipt Number 4761 Amount Paid \$130.	
-D0243/92		
-DC332/87	Fee: 7500 Receipt: 26475	
- D CO004/97	rezone proposed Lot 14 to Rural 1(d)	
-DC E0010/93	rezone to allow shopping complex & res.units	
-DC E0013/92	Rezoning to allow shopping complex & res.units	
-DC M0842/00	resite office,staff amenities, and additional shed for stor	
-DC S0021/01	an aerated septic system refer to MA842/00	
-Digital S0055/96	14 lot subdivision section 96 30/10/98	
-DC S0102/96	a 9 lot subdivision	
	sub-division	

It was advised that you did not requrie the files to be ordered at this stage.

Should you require to discuss this matter further please do not hesitate to contact me on 4560 4435.

Kind regards

Carmen Waters Property Officer Hawkesbury City Council P 024560 4435 cwaters@hawkesbury.nsw.gov.au

For information on Council services please logon to our website at www.hawkesbury.nsw.gov.au

Important: This email is for the use of the intended recipient(s) only. It may contain legally privileged or confidential information. If you are not the intended recipient or believe that you may have received this communication in error, please notify the sender immediately and then delete this message. You must not use, disclose or distribute this email without the author's prior permission. Hawkesbury City Council cannot accept responsibility for any changes that may be made to this message after it was sent.

Please consider the environment before printing this email

Our Ref: 3627311

20 March 2012

Mr. Adam Currie 188 Hawkesbury Valley Way CLARENDON NSW 2756

Dear Mr. Currie,

Subject:	Use of premises as waste storage facility
Property:	Lot 2, DP 700263, 188 Hawkesbury Valley Way CLARENDON NSW 2756 (<i>'the subject premises'</i>)

Reference is made to the subject premises and a report received by Council that building waste is being placed and stored at the subject premises. An inspection by Council Officers on Monday 13 December 2010 confirmed the storage and stockpiling of building waste including construction and demolition material (refer attached photographs).

The use of the subject premises for the purpose of the storage of waste material is not permitted. Accordingly you are to ensure that all waste and debris stored on site is removed and is taken to a waste disposal facility licensed to accept such waste. A copy of receipts detailing the type and quantity of waste disposed should be retained and provided to Council upon request. No material is to be disposed of by burning.

Failure to undertake action as directed may result in Council having no alternative other than to take further regulatory action to ensure compliance which may include the issuing of penalties.

Should you have any questions regarding the above you are requested to contact the undersigned on 4560-4573.

Yours faithfully

Ryan Carr

Ryan Carr Compliance and Enforcement Officer Regulatory Services

Attached: Photographs of the subject premises CC: Property Owner

Photographs of Monday 13 December 2010, Lot 2 DP 700263, 188 Hawkesbury Valley Way CLARENDON



Photographs of Monday 13 December 2010, Lot 2 DP 700263, 188 Hawkesbury Valley Way CLARENDON



ATTACHMENT F



Search results

Your search for: LGA: Hawkesbury City Council

Matched 10 notices relating to 5 sites.

			Search Again Refine Search	
Suburb	Address	Site Name	Notices related to this site	
Kurmond	501 Bells Line Road	BP Service Station	1 former	
McGraths Hill	31 Groves Avenue	Asbestos Contamination	3 former	
Pitt Town	Lot 24 Pitt Town Bottoms Road	Chemical Waste Disposal Site	3 former	
Wilberforce	13 Box Avenue	Chemical Waste Site	1 current	
Wilberforce	12-14 Box Avenue	Macquarie Drums	2 former	

Page 1 of 1

17 July 2012

ATTACHMENT G



You are here: <u>Home</u> > <u>Environment protection licences</u> > <u>POEO Public Register</u> > <u>Search for licences</u>, <u>applications and notices</u>

Search results

Your search for: General Search with the following criteria

Suburb - CLARENDON

returned 0 result

Search Again

ATTACHMENT H

						EPA
			Activity that caused	s60 Form	EPA Initial	Management
Suburb/City	Site Description	Site Address	contamination	received	Assessment	Class
Chatswood	Chatswood Auto Repairs	2 Devonshire Street	Other Petroleum	Yes	In progress	A
Chatswood	Coles Express Chatswood	877-879 Pacific Highway	Service Station	Yes	In progress	A
Chatswood	Former Caltex Service Station	607 Pacific Highway	Service Station	No	Completed	С
Chatswood West	Chatswood Toyota	728 Pacific Highway	Service Station	Yes	Completed	С
Cherrybrook	Caltex Service Station	67 Shepherds Dr	Service Station	Yes	In progress	В
Chester Hill	Former Orica	127 Orchard Road	Chemical Industry	Yes	Completed	С
Chipping Norton	Former ACR	85-107 Alfred Street	Chemical Industry	Yes	Completed	С
Chipping Norton	Mobil Depot	49-51 Riverside Road	Other Petroleum	No	Completed	Н
	Former Sydney Wiremills				•	
Chiswick	(BHP) site	Blackwall Point Road	Other Industry	Yes	Completed	F
Chittaway Point	Caltex Service Station	100 Chittaway Rd	Service Station	Yes	In progress	В
Chullora	Chullora Railway Workshops	Worth Street	Other Industry	ves	In Progress	A
Clarence	Clarence Colliery	Chifley Road	Other Industry	Yes	In progress	A
Clarendon	Coles Express Clarendon	244 Richmond Road	Service Station	Yes	In progress	A
Clearfield	Former Pamplings Dip Site	Off Clearfield Road	Cattle Dip	yes	Completed	G
Clybucca	BP Service Station	1 Pacific Highway	Service Station	Yes	In Progress	E
Clyde	Mobil Service Station	3 Parramatta Road	Service Station	Yes	In progress	A
Cobar	Caltex- Cobar	56-58 Marshall Street	Service Station	Yes	In progress	В
Cobar	Caltex Service Station	Barrier Hwy	Service Station	Yes	In progress	В
Cobar	Caltex Service Station	Lot 10 Railway Parade	Service Station	Yes	In progress	В
Cobar	Mckinnons Gold Mine	Cobar	Metal Industry	Yes	In progress	В
Coffs Harbour	Aussitel Backpackers Hostel	312 Harbour Drive	Service Station	Yes	Completed	CG
Coffs Harbour	BP Service Station	134 Pacific Highway	Service Station	No	Completed	С
Coffs Harbour	Caltex Service Station	157 Orlando St	Service Station	Yes	In progress	В
Coffs Harbour	Caltex Service Station	Cnr Pacific Hwy & Halls Rd	Service Station	Yes	In progress	В
Coffs Harbour	Coffs Harbour Airport Mobil	Beatties Fuel Depot	Other Petroleum	No	Completed	CG
Coffs Harbour	Dan Murphy's Coffs Harbour	10 Elbow Street	Service Station	Yes	In progress	A
Coffs Harbour	Mobil Service Station	314-316 Harbour Drive	Service Station	Yes	Completed	С
		Park Beach Plaza, Pacific				
Coffs Harbour	Woolworths Petrol	Highway	Service Station	Yes	In Progress	E
Coleambally	Mobil Depot	19 Bencubbin Avenue	Other Petroleum	Yes	In progress	A